## **Automotive Car Dealership**

RESULTS
REAL ESTATE PARTNERS, LLC

485 State Road 436 Casselberry, FL 32707



## PROPERTY HIGHLIGHTS

- 47,031 SF Auto Sales and Service Facility on 5.82 Acres of Land
- Nice Indoor Showroom with Salesman Offices and Finance Areas
- (4) Buildings that can be Leased Separately from the Main Facility
- 12,000 SF Paint and Body Facility with Downward Draft Paint Booths in Place can be Leased for \$12,000 NNN a month
- 5.82 Acres of Land with a 7.2/1000 Parking Ratio on Main Lot
- 29 Service Bays on Main Building with Lifts and FF&E in Place
- Video Surveillance, IT/Server Room, ADA Compliant
- Easy Access to I-4, HW 17-92, Red Bug Lake Road, Maitland Blvd, SR 434 and Aloma Ave
- Owner has Additional 2.79 Acres of Contiguous Land Available for Future Expansion or Overflow Parking. (See Broker for details)
- Landlord will Improve Space or Subdivide for Credit Tenant
- Great Redevelopment Facility with Access from SR 436 and Fern Park Blvd and beside Sam's Wholesale Warehouse
- Up to 100% Financing Available (see broker for details)
- Lease Amount: \$30,000 NNN
  - For Sale: \$5,995,000

#### CONTACT

VIDEO & AUD I O

Vincent F. Wolle, CCIM, SIOR 407.448.1823 *mobile* CREManager@Gmail.com

Results Real Estate Partners, LLC

Licensed Commercial Real Estate Brokers

108 Commerce Street, Suite 200 Lake Mary, Florida 32746

> 407.647.0200 main 407.647.0205 fax

www.ResultsREPartners.com

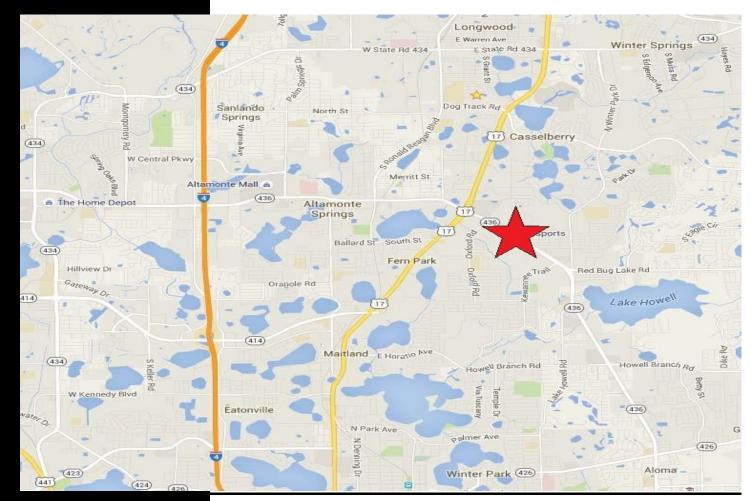
This information is from sources we deem reliable and is subject to prior sale, lease, withdrawal without notice, or change in prices, rates, or conditions. No representation is made as to the accuracy of any information furnished.

# FOR SALE

## **Automotive Car Dealership**

485 State Road 436 Casselberry, FL 32707





#### CONTACT

Vincent F. Wolle, CCIM, SIOR 407.448.1823 mobile CREManager@Gmail.com

#### Results Real Estate Partners, LLC

Licensed Commercial Real Estate Brokers 108 Commerce Street, Suite 200 Lake Mary, Florida 32746

> 407.647.0200 main 407.647.0205 fax

www.ResultsREPartners.com

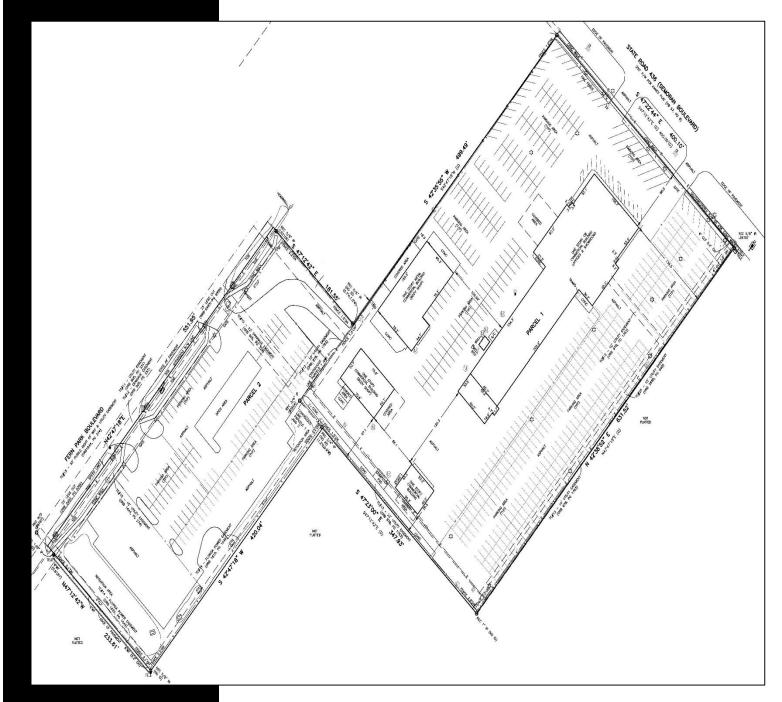


This information is from sources we deem reliable and is subject to prior sale, lease, withdrawal without notice, or change in prices, rates, or conditions. No representation is made as to the accuracy of any information furnished.

## **Automotive Car Dealership**

485 State Road 436 Casselberry, FL 32707





#### Results Real Estate Partners, LLC

Licensed Commercial Real Estate Brokers 108 Commerce Street, Suite 200 Lake Mary, Florida 32746

> 407.647.0200 main 407.647.0205 fax

www.ResultsREPartners.com

#### CONTACT

Vincent F. Wolle, CCIM, SIOR 407.448.1823 mobile CREManager@Gmail.com

This information is from sources we deem reliable and is subject to prior sale, lease, withdrawal without notice, or change in prices, rates, or conditions. No representation is made as to the accuracy of any information furnished.

## **Automotive Car Dealership**

RESULTS
REAL ESTATE PARTNERS, LLC

485 State Road 436 Casselberry, FL 32707













Results Real Estate Partners, LLC

Licensed Commercial Real Estate Brokers
108 Commerce Street, Suite 200

Lake Mary, Florida 32746


# **Automotive Car Dealership**

RESULTS
REAL ESTATE PARTNERS, LLC

485 State Road 436 Casselberry, FL 32707













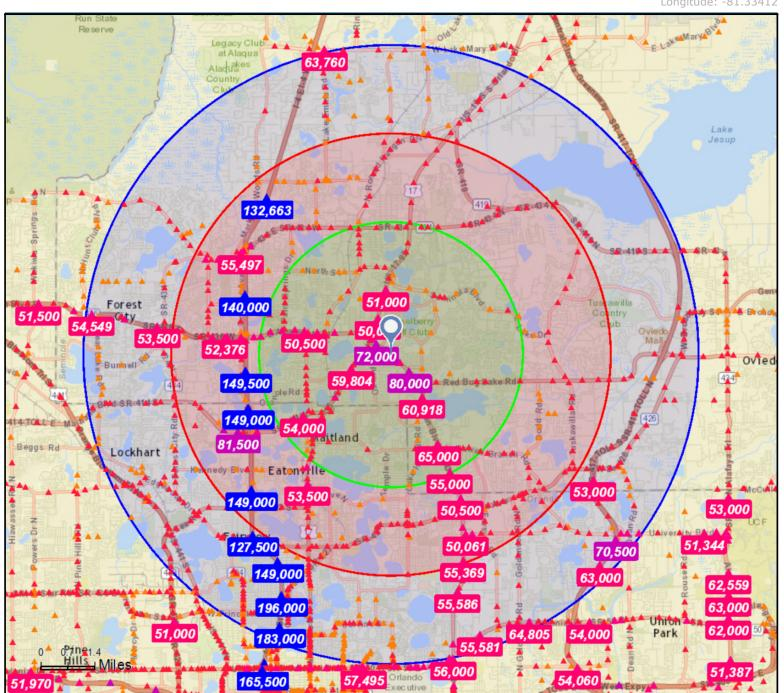


### Traffic Count Map

485 SR-436 E, Casselberry, Florida, 32707 Rings: 3, 5, 7 mile radii

Prepared by Esri Latitude: 28.65591

Latitude: 28.65591 Longitude: -81.33412





Source: ©2015 Market Planning Solutions, Inc.

Average Daily Traffic Volume

Up to 6,000 vehicles per day

▲6,001 - 15,000

**▲ 15,001 - 30,000** 

▲ 30,001 - 50,000

▲ 50,001 - 100,000

▲More than 100,000 per day



April 05, 2016



485 SR-436 E, Casselberry, Florida, 32707 Ring: 3 mile radius

Prepared by Esri Latitude: 28.65591 Longitude: -81.33412

Summary	Cer	nsus 2010		2015		2
Population		83,418		83,763		85
Households		35,413		35,765		36
Families		21,224		21,202		21
Average Household Size		2.33		2.32		
Owner Occupied Housing Units		22,638		21,358		21
Renter Occupied Housing Units		12,775		14,406		14
Median Age		40.3		41.3		
Trends: 2015 - 2020 Annual Rate		Area		State		Nati
Population		0.40%		1.05%		0.
Households		0.44%		1.05%		0.
Families		0.32%		0.95%		0.
Owner HHs		0.31%		0.91%		0.
Median Household Income		2.38%		2.89%		2.
			20	)15	20	020
Households by Income			Number	Percent	Number	Pe
<\$15,000			4,186	11.7%	3,847	10
\$15,000 - \$24,999			4,207	11.8%	3,139	
\$25,000 - \$34,999			4,096	11.5%	3,453	9
\$35,000 - \$34,999			5,071	14.2%	4,873	13
\$50,000 - \$74,999			7,079	19.8%	7,859	2:
\$75,000 - \$99,999			4,621	12.9%	5,625	15
\$100,000 - \$149,999			3,825	10.7%	4,360	1:
				3.3%		1.
\$150,000 - \$199,999 \$200,000 -			1,179	3.3% 4.2%	1,675	2
\$200,000+			1,501	4.2%	1,735	-
Median Household Income			\$50,741		\$57,069	
Average Household Income			\$68,597		\$78,154	
Per Capita Income			\$29,449		\$33,630	
	Census 20	10	20	15	20	020
Population by Age	Number	Percent	Number	Percent	Number	Pe
0 - 4	4,365	5.2%	4,161	5.0%	4,207	
5 - 9	4,547	5.5%	4,289	5.1%	4,256	į
10 - 14	4,688	5.6%	4,539	5.4%	4,520	
15 - 19	5,233	6.3%	4,419	5.3%	4,423	ļ
20 - 24	5,801	7.0%	5,752	6.9%	4,866	
25 - 34	11,512	13.8%	12,311	14.7%	13,008	1!
35 - 44	10,972	13.2%	10,212	12.2%	10,837	12
45 - 54	12,779	15.3%	11,897	14.2%	10,740	12
55 - 64	10,681	12.8%	11,437	13.7%	11,973	14
65 - 74	6,573	7.9%	8,173	9.8%	9,295	10
75 - 84	4,326	5.2%	4,433	5.3%	5,018	
85+	1,942	2.3%	2,140	2.6%	2,291	2
0JT	1,942 Census 20			2.6%		020
Race and Ethnicity	Number	Percent			Number	
•			Number	Percent		Pe
White Alone	68,117	81.7%	66,770	79.7%	66,517	7
Black Alone	7,310	8.8%	7,885	9.4%	8,533	10
American Indian Alone	290	0.3%	319	0.4%	361	(
Asian Alone	2,128	2.6%	2,291	2.7%	2,535	:
Pacific Islander Alone	58	0.1%	67	0.1%	74	(
Some Other Race Alone	3,189	3.8%	3,696	4.4%	4,225	4
Two or More Races	2,326	2.8%	2,736	3.3%	3,187	:
Highania Origin (Apr. Bara)	1 4 717	17.60/	17 100	20 50/	20.201	3.
Hispanic Origin (Any Race)	14,717	17.6%	17,180	20.5%	20,281	23

April 05, 2016

©2015 Esri Page 1 of 6

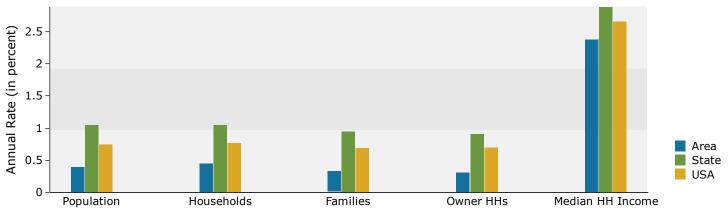


485 SR-436 E, Casselberry, Florida, 32707 Ring: 3 mile radius

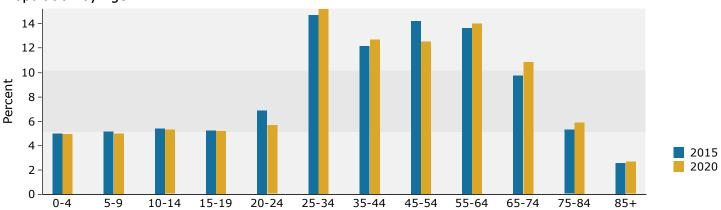
Prepared by Esri Latitude: 28.65591

Latitude: 28.65591 Longitude: -81.33412

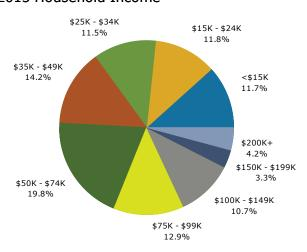
#### Trends 2015-2020



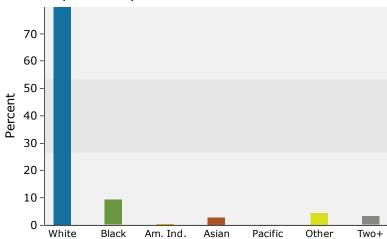
#### Population by Age



#### 2015 Household Income



#### 2015 Population by Race



2015 Percent Hispanic Origin: 20.5%



485 SR-436 E, Casselberry, Florida, 32707 Ring: 5 mile radius

Prepared by Esri Latitude: 28.65591 Longitude: -81.33412

Summary	Cer	sus 2010		2015		2
Population		227,284		231,782		240
Households		95,626		98,142		102
Families		57,594		58,367		60
Average Household Size		2.34		2.33		
Owner Occupied Housing Units		59,336		56,583		58
Renter Occupied Housing Units		36,290		41,559		43
Median Age		39.5		40.4		
Trends: 2015 - 2020 Annual Rate		Area		State		Nati
Population		0.78%		1.05%		0.
Households		0.86%		1.05%		0.
Families		0.68%		0.95%		0.
Owner HHs		0.65%		0.91%		0.
Median Household Income		2.52%		2.89%		2.
Treature Treature		2.0270	20	15	20	020
Households by Income			Number	Percent	Number	Pei
<\$15,000			11,252	11.5%	10,640	10
\$15,000 - \$24,999			10,400	10.6%	7,869	-
\$25,000 - \$24,999			10,531	10.7%	8,852	8
\$35,000 - \$34,999 \$35,000 - \$49,999			14,297	14.6%	13,738	13
\$55,000 - \$49,999 \$50,000 - \$74,999			19,085	19.4%	21,453	20
\$75,000 - \$74,999 \$75,000 - \$99,999			12,070	12.3%		14
					15,105	
\$100,000 - \$149,999			11,591	11.8%	13,517	13
\$150,000 - \$199,999			4,381	4.5%	5,984	
\$200,000+			4,535	4.6%	5,274	Ţ
Median Household Income			\$52,314		\$59,254	
Average Household Income			\$72,177		\$81,850	
Per Capita Income			\$30,614		\$34,832	
	Census 20	10	20	15	20	020
Population by Age	Number	Percent	Number	Percent	Number	Pe
0 - 4	11,639	5.1%	11,259	4.9%	11,692	4
5 - 9	12,342	5.4%	11,698	5.0%	11,770	4
10 - 14	13,414	5.9%	12,628	5.4%	12,630	į
15 - 19	15,544	6.8%	13,801	6.0%	13,502	į
20 - 24	16,943	7.5%	17,689	7.6%	16,083	(
25 - 34	31,193	13.7%	33,797	14.6%	36,540	15
35 - 44	29,639	13.0%	27,884	12.0%	30,202	12
45 - 54	34,826	15.3%	32,763	14.1%	29,729	12
55 - 64	28,352	12.5%	31,114	13.4%	33,274	13
65 - 74	16,775	7.4%	21,704	9.4%	25,428	10
75 - 84	11,129	4.9%	11,421	4.9%	13,511	į
85+	5,487	2.4%	6,025	2.6%	6,583	2
	Census 2010		2015		2020	
Race and Ethnicity	Number	Percent	Number	Percent	Number	Pei
White Alone	182,135	80.1%	180,951	78.1%	183,147	76
Black Alone	22,175	9.8%	24,302	10.5%	27,013	11
American Indian Alone	749	0.3%	830	0.4%	953	(
Asian Alone	6,813	3.0%	7,501	3.2%	8,523	
Pacific Islander Alone	139	0.1%	164	0.1%	190	(
Some Other Race Alone	8,668	3.8%	10,200	4.4%	11,882	2
Two or More Races	6,604	2.9%		3.4%		
TWO OF MOTE RACES	0,004	۷.۶%	7,833	J. <del>4</del> %	9,235	3
Hispanic Origin (Any Race)	39,818	17.5%	47,176	20.4%	56,697	23

April 05, 2016

©2015 Esri Page 3 of 6

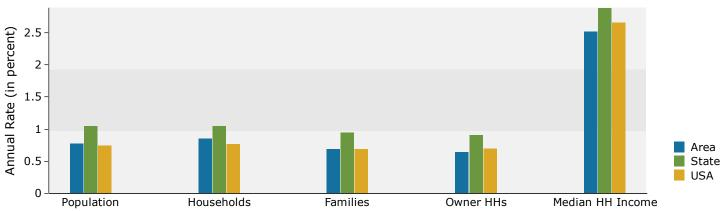


485 SR-436 E, Casselberry, Florida, 32707 Ring: 5 mile radius

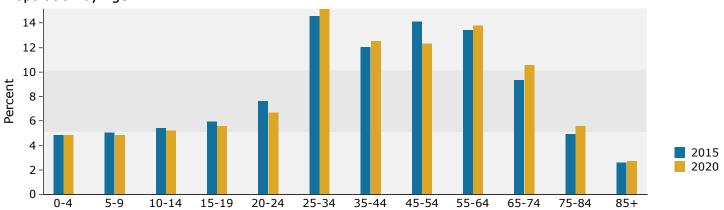
Prepared by Esri Latitude: 28.65591

Longitude: -81.33412

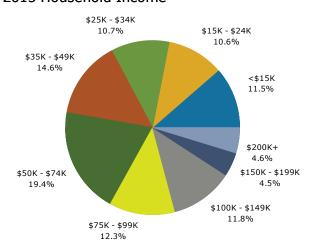
#### Trends 2015-2020



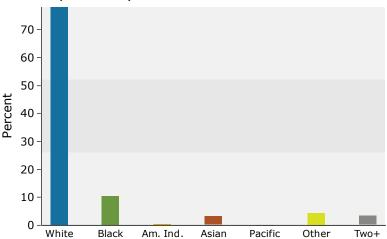
#### Population by Age



#### 2015 Household Income



#### 2015 Population by Race



2015 Percent Hispanic Origin: 20.4%



485 SR-436 E, Casselberry, Florida, 32707 Ring: 7 mile radius

Prepared by Esri Latitude: 28.65591 Longitude: -81.33412

Summary	Cer	sus 2010		2015		2
Population		386,477		398,970		418
Households		160,829		166,850		175
Families		97,038		99,428		103
Average Household Size		2.37		2.36		
Owner Occupied Housing Units		97,388		93,467		97
Renter Occupied Housing Units		63,441		73,383		78
Median Age		38.2		39.0		
Trends: 2015 - 2020 Annual Rate		Area		State		Nati
Population		0.97%		1.05%		0.
Households		1.05%		1.05%		0.
Families		0.86%		0.95%		0.
Owner HHs		0.80%		0.91%		0.
Median Household Income		2.61%		2.89%		2.
			20	15	20	020
Households by Income			Number	Percent	Number	Pe
<\$15,000			19,393	11.6%	18,530	10
\$15,000 - \$24,999			17,070	10.2%	12,877	-
\$25,000 - \$34,999			16,720	10.0%	13,926	
\$35,000 - \$49,999			24,322	14.6%	23,571	13
\$50,000 - \$74,999			31,825	19.1%	36,187	20
\$75,000 - \$99,999			20,245	12.1%	25,321	14
\$100,000 - \$149,999			20,413	12.2%	24,040	13
\$150,000 - \$199,999			8,289	5.0%	11,257	6
\$200,000+			8,572	5.1%	10,064	5
Ψ200/0001			0,372	3.1 70	10,001	
Median Household Income			\$53,258		\$60,571	
Average Household Income			\$74,516		\$84,538	
Per Capita Income			\$31,315		\$35,637	
Ter capita meome	Census 20	10		15		020
Population by Age	Number	Percent	Number	Percent	Number	Pe
0 - 4	20,321	5.3%	19,933	5.0%	21,090	
5 - 9	20,962	5.4%	20,428	5.1%	20,759	
10 - 14	23,101	6.0%	21,765	5.5%	22,091	
15 - 19	26,975	7.0%	24,133	6.0%	23,313	
20 - 24	30,774	8.0%	32,038	8.0%	29,660	-
25 - 34	55,295	14.3%		15.4%		16
25 - 34 35 - 44	51,663	13.4%	61,390	12.4%	68,630 53,257	12
45 - 54		15.5%	49,556	14.2%	,	
	60,002		56,538 53,154		51,893	1:
55 - 64	46,949	12.1%	53,154	13.3%	56,941	13
65 - 74	25,937	6.7%	34,106	8.5%	41,129	9
75 - 84	16,626	4.3%	17,242	4.3%	20,551	4
85+	7,872	2.0%	8,687	2.2%	9,456	
	Census 20		2015		2020	
Race and Ethnicity	Number	Percent	Number	Percent	Number	Pe
White Alone	306,630	79.3%	308,346	77.3%	315,101	75
Black Alone	38,313	9.9%	42,300	10.6%	47,277	1:
American Indian Alone	1,265	0.3%	1,418	0.4%	1,633	(
Asian Alone	13,822	3.6%	15,421	3.9%	17,703	4
Pacific Islander Alone	226	0.1%	260	0.1%	293	(
Some Other Race Alone	14,912	3.9%	17,698	4.4%	20,765	!
Two or More Races	11,309	2.9%	13,526	3.4%	16,001	:
Hispanic Origin (Any Pass)	60 011	17 00/	02 464	20.70/	00 002	3.
Hispanic Origin (Any Race)	68,811	17.8%	82,464	20.7%	99,982	23

April 05, 2016

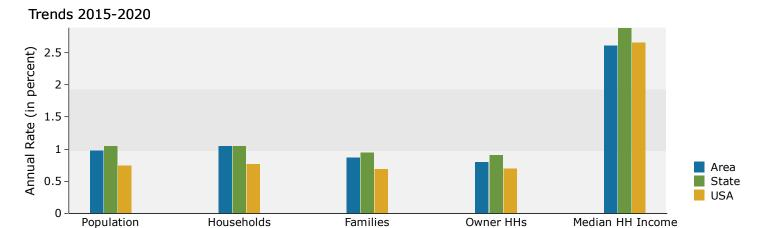
©2015 Esri Page 5 of 6



485 SR-436 E, Casselberry, Florida, 32707 Ring: 7 mile radius

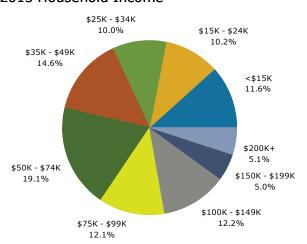
Prepared by Esri atitude: 28.65591

#### Latitude: 28.65591 Longitude: -81.33412

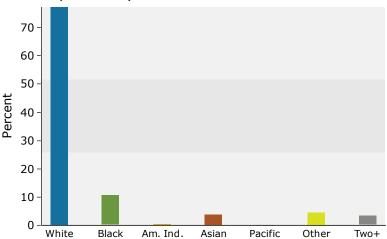


#### Population by Age 16 14 12 10 8 6 4 2015 2020 5-9 35-44 45-54 55-64 0-4 10-14 15-19 20-24 25-34 65-74 75-84 85+

#### 2015 Household Income



#### 2015 Population by Race



2015 Percent Hispanic Origin: 20.7%